COMPANY SURGEONS.

Dr. Roscoe C. Webb, Chief Surgeon, Omce phone Ma 7008,
House, Co 4101, 1849 Med. Arts Bldg., Minneapolis,
Minn.
Dr. Ernest R. Anderson, Assistant Chief Surgeon, Office phone
Ma 7508, House, Lo 9836, 1849 Med. Arts Bldg., Minne-
apolis, Minn.
Dr. F. J. Savage, Division Surgeon, Office phone Ga 3633,
House, El 5001, 393 Lowry Bldg., St. Paul, Minn.
Dr. E. H. Frost, Division Surgeon,
Dr. H. W. Goehrs, Assistant Division Surgeon St. Cloud, Minn.
Dr. S. A. Donahoe, Asst. Division SurgeonSioux Falls, S. D.
Dr. Clarence V. Bateman, Asst. Div. Surgeon. Wahpeton, N. D.
Dr. Louis T. Obrien, Asst. Div. SurgeonBreckenridge, Minn.
Dr. E. C. Cobb. Assistant Division Surgeon, Sioux City, Iowa.
Dr. O. S. Randall, Asst. Division Surgeon Watertown, S. D.
Dr. Egil Boeckmann, Chief Ophthalmic Surg., St. Paul, Minn.
Dr. C. N. Spratt, Ophthalmic SurgeonMinneapolis, Minn.
Dr. W. T. Wenner, Ophthalmic SurgeonSt. Cloud, Minn.
Dr. J. E. Reeder, Ophthalmic SurgeonSioux City, Iowa

LOCAL SURGEONS.

Dr. J. E. Bruner	Abandaan S D
Dr. T. P. Ranney	
Dr. William C. Kaufman	
Dr. C. L. Scofield	Dongon Minn
Dr. Oscar Daignault	
Dr. W. E. Wray	
Dr. L. E. Jordan	
Dr. Arthur Thompson Dr. A. C. Peterson	Doggel Minn
Dr. A. G. Maercklein	
Dr. F. C. DeVall	
Dr. I. L. Oliver	Graceville, Minu.
Dr. M. S. Nelson	
Dr. M. L. Ransom	
Dr. E. J. Beithon	Hankinson, N. D.
Dr. Wm. D. Lyle	
Dr. Charles E. Baker	
Dr. Leonard Harriman	
Dr. J. C. Shirley	
Dr. O. W. Scholpp	Hutchinson, Minn.
Dr. V. S. Irvine	
Dr. Karl A. Danielson	
Dr. B. C. Ford	
Dr. F. D. Gray	
Dr. W. W. Yaeger	Marshall, Minn.
Dr. H. D. Oggel	Maurice, Iowa
Dr. O. J. Grundset	
Dr. J. P. Wilkins	Mound, Minn.
Dr. Fred W. Behmler	Morris, Minn.
Dr. Rudolph J. Ripple	New London, Minn.
Dr. C. R. Myre	
Dr. T. J. Bloedel	
Dr. John G. Lohmann	Pipestone, Minn,
Dr. Gilman H. Goehrs	St. Cloud, Minn,
Dr. G. D. Brand	St. Paul, Minn.
Dr. W. D. Brodie	St. Paul. Minn.
Dr. William Maris	Sloux Center. Ia.
Dr. Arch F. O'Donoghue	Sioux City, Ia.
Dr. C. L. Roholt	
Dr. H. J. Bartron	
Dr. Harry T. Kenney	Watertown, S. D.
Dr. B. J. Branton	
Dr. R. J. Hodapp	
Dr. V. I. Lacey	

- F. J. McGUIRE, Chief Dispatcher.
- H. J. SURLES, Train Master.
- D. B. JENKS, Train Master.
- J. H. BOYD, Train Master.
- E. S. PINKERTON, Train Master.
- J. G. FREEMAN, Train Master.
- J. E. GORMAN, Train Master.
- F. C. SPENCER, Superintendent Terminals, Minneapolis.

Scanned from the Dean Ogle Collection.



GREAT NORTHERN RAILWAY COMPANY

WILLMAR DIVISION

TIME TABLE 58

EFFECTIVE 12:01 A.M.

CENTRAL TIME

Sunday, August 11, 1946.

Be positive you have with you while on duty, CURRENT TIME TABLE and SPECIAL INSTRUCTIONS relating thereto.

M. J. WELSH, SuperIntendent.

- J. M. BUDD, Asst. General Manager.
- C. McDONOUGH, General Manager.
- J. B. SMITH, General SuperIntendent Transportation.

2 EASTWARD				FIRS'	T SUB	DIVISI	ON						· · · · · · · · · · · · · · · · · · ·
Time Table No. 58	в			FIRST	CLASS				SEC	OND CL	ASS	-	
Effective August 11, 1946	Distance from Willmar	28	4	32	2			410	60	416	430		SIGNS
STATIONS	Distan Willm	Daily	Daily	Daily Ex. Sunday	Daily			Daily	Daily Ex. Sunday	Daily	Daily		
ST. PAUL	102.19	a 6.30 a m			A 9.45Pm	•							к
MINNEAPOLIS	91.62	6.05Am	7.15Am		9.20Pm				A 4.45Pm				K
TRAINS BETWEEN ST.	PAUL	AND L	YNDAL	JCT. W	ILL BE	GOVER	NED BY	TWIN C	ITY TEI	RMINAL	STIME	TABLE.	
LYNDALE JCT	90.01	A 5.43 Am	A 6.57Am	ļ	A 9.05Pm			A 9.40Am	A 4.25Pm	A 7.00Pm	A 2.35Am		DNJW
CEDAR LAKE	88.27			ļ	ļ			•••••	• • • • • • • • • • • • • • • • • • • •		•••••		PX
2.48 HOPKINS JCT	85.79	5.36	6.48		8.59	 		9.30	4.13	6.52	2.24		XPJ
€WAYZATA	78. 29	5.25	£ 6.37		8.48	 		9.17	s 4.01	6.41	2.14		RDPW
HUTCHINSON JCT	77.83	5.24	6.34		8.46			9.16	և 3.56թո	6.40	2.13	•••••	PJ
HUTCHINSON JCT	75.19	5.21	s 6.29	 	8.42			9.11		6.35	2.08		DP
4.37 MAPLE PLAIN 9	70.82	5.15	s 6.20	 	8.36	. 		9.04		6.25	1.58		DΡ
6.99 DELANO	63.83	5.05	s 6.04	ļ	8.25			8.52	.,	6.10	1.43		DNWI
	57.13	4.57	s 5.52]	8.16			8.40	• • • • • • • • • • • • •	5.57	1.30		DP
WAVERLY	54.35	4.53	s 5.46		8.12			8.34	•••••	5.52	1.25		DP
HOWARD LAKE	49.82	4.46	s 5.36		8.05			8.24		5.42	1.15		DNP
	43.04	4.38	s 5.25		7.57			8.09		5.30	1.05		DP
5.80 PASSEL ⋛	87.24	4.31	s 5.15		7.49			7.54		5.20	12.55		DNPW
DARWIN	82.10	4.25	s 5.05		7.42			7.29		5.08	12.40	• • • • • • • • • • • • • • • • • • •	DP
LITCHFIELD	26.00	s 4. 1 7	s 4.55		7.34			7.19		4.58	12.30		DNW
GROVE CITY	18.82	4.06	f 4.39		7.24			7.07		4.45	12.05Am	-	DP
5.12 SEATWATER	13.20	3.59	f 4.31		7.17		A 22	6.55		4.35	11.40		DNIP
7.36 KANDIYOHI	5.84	3.50	s 4.21		7.06			6.30		4.20	11.20		DP
백 4.66 로 WILLMAR JCT	1.18			A 12.05Pm	-(-			6.05		4.05	11.05		PJX
WILLMAR JCT	<u></u>	L 3.40Am	ъ 4.10Ап	L 12.01Pm	L_6.55Pm		,	L 6.00Am			L 1.00Pm	<u></u>	ORDNK BXWC
Time Over Subdivision Average Speed Per Hour		2.03 43.91	2.47 32.34	.04 17.70	2.10 41.54			8 . 40 24 . 57	25.67	3.00 30.00	3.35 25.39	·	

No. 2 stops at Litchfield to discharge revenue passengers from Williston and points west and at Wayzata to discharge passengers from Fargo and west and to pick up passengers destined Chicago and east using Empire Builder east of St. Paul.

					•		FIRS	ST SU	BDIVIS	ION			WESTWARD	3
abere	Car Capaci		SEC	COND CL	ASS			FIRST	CLASS			B	Time Table No. 58	Calls
Station Numbers			409	401	61			3	31	1	27	noe from ul	Effective August 11, 1946	aph C
Btatio	Sidings	Other Tracks	Daily	Daily	Daily Ex. Sunday			Daily	Daily Ex. Sunday	Daily	Daily	Distance St. Paul	STATIONS	Telegraph
0					7.45			L 9.15Pn	1	L 8.50Am			ST. PAUL	A
11	TDAI		ETMEE	L CT DA	L 7.45Am	LVNDA		9.55Pn		9.25 _{Am}	9.18Am	10.57	MINNEAPOLIS	8
	IRAII	NS B	EIWEE	1 51. PA	UL AND	LINDA	LE JUI.		7	KNED B	Y TWIN	CITY	TERMINALS TIME TABLE.	
	Yard		L 8.30 PM	L 7.00Am	L 8.00Am			L 10.00pm	n	L 9.30Am	L 9.22Am	12.18	LYNDALE JCT	UD
A 18	Yard	1394	8.42	710	8.08			10.06		0.75		13.92	CEDAR LAKE	
A 17 A 24	W 80	20	9.00	7.10	a 8.23			10.00		9.35 9.45	9.27 9.35	16.40	HOPKINS JCT	
A 24	W 80		9.00	7.26	A 8.25Am			10.17	*	9.45 9.46	9.35 9.36	28.90 24.36	WAYZATA	WA
			7.02	7.20	A O.Z.JAM			10.18		9.40	9.30	24.30	2.64 1 ONG 1 AKE	
A 27	E 79	. 14	9.08	7.32				1 10.23		9.49	9.39	27.00	LONG LAKE	ON
A 82	W 104	13	9.18	7.42				s 10.30]	9.55	9.44	31.87	MAPLE PLAIN	MA
A 89	E 80	49	9.35	7.55				s 10.42		10.04	9.51	88 86	DELANO 87	DA
A 45	Contin-	18	9.50	8.07				1 10.52		10.13	9.58	45.06		МО
A 48	287	17	9.55	8.12				1 10.57		10.16	10.01	47.84	WAVERLY	WY
A 58	292	52	10.05	8.24				s 11.07		10.23	10.06	52.87	HOWARD LAKE	RD
A 59	149	141	10.17	8.37				s 11.19		10.31	10.13	59.15	6.28 COKATO	СТ
A 65	E 82 W 79	64	10.40	8.50				s 11.29		10.38	10.19	64.95		DS
A 70	148 E 102	19	10.52	9.01				r 11.37		10.45	10.24	70.09	5.14 DARWIN	DN
A 76	E 102 W 90	127	11.05	9.13				s 11.45		10.53	10.31	76.19	LITCHFIELD	F D
A 84	160	56	11.20	9.28				s I 2.05An	1,	11.03	10.39	8 3 .87	GROVE CITY	G
A 89	84	74	11.30	9.38		,		s 12.12		11.10	10.45	88.99	5.12 ATWATER	WR
A 97	E 80	26	11.45	9.50				f 12.21	<u> </u>	11.19	10.53	96.35	KANDIYOHI	KD
			11.55	10.00				12.27	Ia_10.40Am	11.25	10.58	101.01	# 4.66 # J.18	
A 102	Yard	1534	A 12.05Am	▲ 10.10Am				A 12.30An	A 10.45Am	A 11.30Am	A 11.00Am	102.19	(8 WILLMAR)	WD
			8.35 25.11	3.10 28.42	.25 29.78			2.30 36.00	.05 14.16	2.00 45.00	1.38 55.10		Time Over Subdivision Average Speed Per Hour	

No. 1 stops at Wayzata to discharge passengers from Chicago and east and to pick up passengers destined Fargo and west and at Litchfield to pick up revenue passengers destined Williston and

4 EASTWARD				SECC	ND SU	JBD IVI	SION					
Time Table No. 58	3 8 0					CLASS			 SEC	OND CL	ASS	
Effective August 11, 1946	Distance from Breckenridge	28	4	52	184	2			410	416	430	SIGNS
STATIONS	Dista	Daily	Daily	Daily	Daily Ex. Sun.	Daily	- 		 Daily	Daily	Daily	
ш [WILLMAR	112.67	A 3.30Am	A 4.00Am	A 12.10Am		A 6.55Pm			 A 5.50Am	A 2.10Pm	A 9.50Pm	RDNWB OCKX
SIOUX CITY LINE JCT.	112.26			L 12.05Am					 			PJX
	106.06	3.17	f 3.50			6.42			 5.25	1.42	9.22	DNIP
KERKHOVEN	98,63	3.07	f 3.40			6.35			 5.13	1.30	9.10	DP
MURDOCK	94.14	2.59	f 3.32			6.30			 5.05	1.20	9.00	DP
4.65 DE GRAFF	89.49	2.52	f 3.23			6.25			 4.55	1.10	8.50	DP
7.41 BENSON	82.08	s 2.42	s 3.14			s 6.16			 4.40	12.58	8.38	DNI WKX
WATERTOWN LINE JCT.	81.29		ļ						 	401	403	PYJ
CLONTARF	76.40	2.29	f 3.04			6.06			 4.27	12.50	8.26	DP
5.87 HYNES	70.53	2.21	2.56			6.01			 4.17	12.40	8.17	P
말로HANCOCK	70.53 70.53 66.18	2.15	f 2.50			5.56			 4.10	12.33	-8.10	DNP
등록 Browns Valley Line Jct.	58.34		s 2.33						 409_	27		PY DNW
8.21	57.33	s 2.03	I .			s 5.45		ļ	 3.45 2.57	12.05Pm		CKXI
DONNELLY	49.12 49.65	1.53	1 2.23			5.30				11.42	7:20	DP
HERMAN	88.65	1.42	s 2.09			5.20			 2.40	11.22	6.58	DNP
4.89 NORCROSS 6.47	33.76	1.36	s 2.00			5.15			 2.28	11.10	6.45	DNPW
CHARLESVILLE	27.29	1.28	1.50			5.09			 2.17	10.58	6.30	P
2.17	22.26	1.22	f 1.42			5.04			 2.07	10.48	6.20	DP
M. St. P. & S. S. M. Rv. Cross.	20.09]			 			1
. ABERDEEN LINE JCT	17.53	1.17	1.37		A 5.15Am	4.59			 2.00	10.40	6.10	PYJ
2.49 CAMPBELL	15.04	1:14	f 1.34		s 5.05	4.57			 1.55	10.35	6.05	DNI
DORAN	7.88	1.05	f 1.25		8 4.50	4.50			 1.40	10.20	5.50	DP
P. RY. CROSSING	1.58	1255	410		T 420				 - 130:	* 10.001	T 5305	PIX RDNWCE
Time Over Subdivision		L 12.55An	l		L 4.30Am				 	L 10.00Am		YOKX
Average Speed Per Hour		2.35 43.61	2.45 40.99	.05 4.92	.45 23.37	2.15 50.08			4.30 25.03	4.10 27.04	4.20 26.00	

Westward trains are superior to eastward trains of the same class, except Nos. 2, 4 and 28 are superior to No. 183, Campbell to Aberdeen Line Jct.

						*******	SEC	OND	SUBDI	VISION	T			WESTWARD	5
bers	Caps		SEC	OND CL	ASS		•	FI	RST CL	ASS			в	Time Table No. 58	Calle
Station Numbers			403	401	409			183	1	27	51	3	Distance from Willmar	Effective August 11, 1946	
Static	Sidings	Other Tracks	Daily	Daily	Daily			Daily Ex. Sun.	Daily	Daily	Daily	Daily	Dista Willn	STATIONS	Telegraph
A102	Yard	1534	L 7.15Pm	L 1.45Am	L 1.15Am				L 11.30Am	L 11.00Am	L 1.30Am	L 2.45Am	0.41	SIOUX CITY LINE JCT.	WD
A109	W 79	19	7 .35	12.02Pm	1.35				11.39	11.10	A 1.33Am	s 12.55	0.41 6.61	6.20 PENNOCK	К
A116	E 79 W 79	47	7.47	12.14	1.47				11.49	11.18		s 1.07	14.04	7.43 KERKHOVEN	кн
A121	154	32	7.55	12.21	1.56				11.55	11.23		s 1.15	18.53	MURDOCK	CK
A125	138	39	8.02	12.28	2.04				12.01 P m	11.28		s 1.23	23 .18	DE GRAFF	DG
A133	E349 W140	243	8.15	12.40	2.15				s 12.11	s 11.39		s 1.45	30.59	7.41 BENSON	BN
A138	139	38	⁴³⁰ 8,26	12.50	2.29		• • • • • • • • • • • • • • • • • • • •		12.19	11.46		s 1.54	31.38 36.27	WATERTOWN LINE JCT.	CF
A144	86		8.36	1.00	2.40				12.27	11.52		2.03	42.14	CLONTARF	Z CF
A149	77	64	8.46	1.09	2.50				12.33	11.57		s 2.15	46.49	1 7 1 4.00	
										416			54.33	7.84	
A157	82	145	9.00	1.25	3.45				s 12.45	s 1'2.09Pm		2.274 s 2.45	55. 34	1.01 L	MR
A166	E 80	41	9.15	1.40 1.55	3.59 4.13	•••••			12.56	12.19		s 2.57	63.55	B.21 DONNELLY 10.47 HERMAN	DY
A176	W 85	i	9.30									s 3.12	74.02	4.89	HR
A181 A187	132 79		9.37	2.02 2.11	4.20 4.29				1.16	12.38 12.46		s 3.20 3.28	78.91 85.38	NORCROSS	RC
A193	150		9.46 9.54	2.11	4.29				1.24	12.52		s 3.36	90.41	5 03 TINTAH	QN
													92.58	M. St. P. & S. S. M. Ry. Cross.	
			10.01	2.26	4.45			L 11.55Pm	1.35	12.59		3.42	95.14	ABERDEEN LINE JCT	
A200	W119	108	10.07	2.30	4.50			•12.05Am	1.38	1.02	ļ	f 3.47	97.63	2.49 CAMPBELL	СВ
A207	E 80	19	10.20	2.42	5.02	· · · · · · · · · · · · · · · · · · ·		f12.15	i:-56	1.12		f 3.59	104.79	6.30	OD
A214	Yard	1155		A 3.00Pm	A 5.20Am			A 12.30Am	A 2.03Pm	A 1.25Pm		A 4.15Am	111.09 112.67	N. P. RY. CROSSING	BR
			3.25 32,97	3.15 34.66	4.05 28.00			.35 30.13	2.33 44.18	2.25 46.62	.05 4.92	3.30 32.19		Time Over Subdivision Average Speed Per Hour	===

Westward trains are superior to eastward trains of the same class, except Nos. 2, 4 and 28 are superior to No. 183, Campbell to Aberdeen Line Jct.

6	WI	EST	WARD					THI	RD SUBDIVISION						EASTW	ARD
Numbers		ar acity	SECOND	CLASS	FIR	ST CLA	ss	g	Time Table No. 58	Calls	g		FIR	RST CLA	ss	SECOND CLASS
	· e.		437	405	29	7	11	noe from	Effective August 11, 1946	врр	Distance from St. Cloud	SIGNS	8	12	30	438
Station	Sidings	Other Tracks	Daily	Daily	Daily	Daily	Daily	Distance St. Paul	STATIONS	Telegr	Dista. St. Cl	,	Daily	Daily	Daily	Daily
0					L 9.50Pm	L 8.00Pm	L 8.30Am 8.58Am	10.57	ST. PAUL 10.57 MINNEAPOLIS	A	74.82 64.25	ĸ	A 8.00Am	A 4.15Pm 3.50Pm		
		TR	AINS BE	TWEEN					. BE GOVERNED BY	TWI		Y TERM				
	Yard		ւ 8.50Թա	l 7.30Am	L 10.30Pm	L 8.35Pm	L 9.03Am	12.18 12.94	1.61 LYNDALE JCT 0.76 M. W. R. R. CROSSING	UD	62.64 61.88	RDNW XJ	а 7.25Am	A 3.40Pm	A 8.25Pm	а. 3.00Am
17	79	35	9.05	7.4 5	10.42	8. 43	£ 9.13	17.17 18.51	ROBBINSDALE 1.34 M.ST.P.& S.S.M.RY.CROS.	RB	57.65 56.81	DP I	7.10	3.30	r 8.15	2.44
24	87	65	9.17	8.00	10.51	8.52	f 9.25	23.65	05.14 OSSEO	sı	51.17	DP	7.03	3.22	s 8.02	2.32
28 33		12 19	9.30	8.15	11.02	9.04	f 9.30 f 9.36	27,98 32.65	4.33 MAPLE GROVE 4.67 ROGERS	 RO	46.84 42.17	DP	6.47	3.12 3.07	t 7.50	2.17
39	93	25	9.43	8.30	11.10	9.12	f 9.44	38.92	6.27 ALBERTVILLE 8.43	SA	35.90	DP	6.39	2.59	f 7.31	2.05
48	79	43	9.59	8.54	11.20	9.22	s 9.55	47.35	MONTICELLO.	MC	27,47	DNPW	6.29	s 2.49	s 7.21	1.50 1.35
55		28	10.12	9.15	11.28	9.32	f10.05	54.91	ENFIELD		19.91	P	6.20	2.40	1 7.11	1.35
57		34	10.16	9.20	11.32	9.36	#10.08	57.12	HASTY	HA	17.70	DP	6.16	2.36	£ 7.05	1.30
62	80	18	10.24	9.30	11.40	9.43	#10.16	62.15	12.07 1 =		12.67	DP WCYB	6.10	2.30	s 6.56	1.18
75	Yard	1626	A 10.50Pm		A 12.01Am			74.82	Time Over Subdivision	DX		RKDNIX				L 12.50Am
		<u> </u>	2.00 31.32	2,30 25.05	1.31 41.30	1.25 44.21	1.32 40.85		Average Speed Per Hour	<u> </u>	1		1.30 41.76	1.25 44.21	1.45 35.79	2.10 28 91

p.F

WE	ST	WAI	RD					FOURTH SUBDIVISIO	N	-				EASTV	/ARD
Numbers		ar acity	THIRD	CLASS	FIRST	CLASS	Ħ	Time Table No. 58	Calls	eg B		FIRST	CLASS	THIRD	CLASS
				335	49	47	nce from	Effective August 11, 1946		Distance from Browns Valley	SIGNS	48	50	336	
Station	Sidinge	Other Tracks		Mon. Wed. Thur. Sat.	Daily Ex. Sun.	Daily Ex. Sun.	Distance Morris	STATIONS	Telegraph	Dista: Brown		Daily Ex. Sun.	Daily Ex. Sun.	Mon. Wed. Thur. Sat.	
A157				L 5.30Am	L 1.00Pm	L 6.00Am		MORRIS	MR	47.37	RCWDB NXKI	A 10.00Am	A 5.00Pm	A 1.00Pm	
TI	TRAINS BETWEEN BROWNS VALLEY LINE JCT. AND MORRIS WILL BE GOVERNED BY SECOND SUBDIVISION SCHEDULES.														
	L 5.40Am L 1.05Pm L 6.05Am 1.01BROWNS VALLEY LINE JCT 46.86 XPYJ A 9.52Am A 4.55Pm A 12.50Pm														
D 6		28		• 6.05	s 1.22	s 6.20	8.22	ALBERTA	AB	39.15	D	• 9.37	s 4.40	s 12.30	
D12		44		s 6.33	a 1.36	• 6.33	14.27	CHOKIO	KO	83.10	D	s 9.24	4.28	s 12.05 PM	
D18		21		6.55	s 1.47	s 6.46	20.17	JOHNSON	J	27.20	D	9.11	a 4.15	s 11.45	
							26.76	.C. M. ST. P. & P. RY. CROSSING.		20.61					
D25		50		s 7.25	s 2.01	s 7.02	27.21	0.45 GRACEVILLE	GB	20.16	D₩	s 8.54	s 4.01	s 11.20	
D31	ļ	84		a 7.45	2.12	. 7.15	83.09	5.88 BARRY	вх	14.28	σ.	8.43	3.45	± 11.00	
D39	ļ	39		48.26	2.26	s 7.31	40.44	BEARDSLEY	BY	6.93	D	■ 8.26	s 3.30	s 10.30	
D45		57		A 9.00An	A 2.45Pm	A 7.45Am	47.87	BROWNS VALLEY	BV	<u></u>	RDX	L 8.10Am	L 3.10Pm	L 10:00 AM	
				3.30 13.53	1.45 27.06	1.45 27.06		Time Over Subdivision Average Speed Per Hour				1.50 25.83	1.50 25.83	3.00 15.79	
8					Wes	stward tr	ains a	re superior to eastward trains	of th	e same	o class.				·

WE	ST	WARD					FIFTH SUBDIVI	SIO	N				E	ASTWA	RD 7
abere		SECOND	CLASS			Jot.	Time Table No. 58	Calla	g					SECOND	CLASS
Station Number	sity of		61			Distance from Hutchinson Jct.	Effective August 11, 1946	graph C	Distance from Hutchinson	SIGNS				60	
Statio	Capacity Tracks		Daily Ex. Sunday		·	Dista. Hutel	STATIONS	Teleg	Dista: Hutch					Daily Ex. Sunday	
			L 8.25Am				HUTCHINSON JCT		43.97	PJ				A 356Pm	
B2						1.75	ORONO		42.22	•••••					
B3 B4	12					2.98 3.90	0.92 ARCOLA	17	40.99 40.07	D				• 3.46	·····
B5			8.40		1	4.52	0.62 MINNETONKA BEACH		39.45					a 3.40	
B514			0.40			5.39	0.87 NAVARRE		38.58					1	
B6	27		8.45			6.15	0.76 SPRING PARK	PK	37.82	D		• • • • • • • • • • • • • • • • • • • •		3.20	
В7						7.14	0.99 SETON		86.83						
B8	21		a 8.55			8.05	0 91 MOUND 4.57	мu	35.92	D			••••••	a 3 :10	
B13	35		s 9.08			12.62	ST. BONIFACIUS	NI	31.35	D			·····	a 2.55	· · · · · · · · · · · · · · · · · · ·
B17	13		a 9.18		ļ	16.80		- 	27.17				•••••	a 2.45	
B21	32		9.28			20.43	MAYER	KY	23.54	D				a 2.35	
B24	26		9.40	. 		24.24	3.81 NEW GERMANY	NG	19.73	Ð	·····		• • • • • • • • • • • • • • • • • • • •	s 2.25	•••••
B28	28		s 10.00	•		27.89	3 65 LESTER PRAIRIE 7.85	PR.	16.0 8	D				s 2.10	•••••
B36	26		a 10.30	· • • • • • • • • • • • • • • • • • • •		35.74	SILVER LAKE		8.23				••••••	s 1.50	•••••
B44	49		A 11.00Am			43.97	HUTCHINSON	но	<u></u>	RDW				L 1.30Pm	
			2.35 16.93				Time Over Subdivision Average Speed Per Hour							2.26 17.97	, " - + . ·

W.	EST	`WA	RD					SIX	TH SUBDIVISI	ON					E	ASTV	1
Numbers	Capi	ar acity	SECOND CLASS		FIRST	CLASS		Ħ	Time Table No. 58	Calls	8 .			FIRST	CLASS		SECOND CLASS
,		. 5	427	7	11	31	29	tance fre	Effective August 11, 1946		Distance From Willmar Jot.	SIGNS	8	32	12	30	428
Station	Sidings	Other Tracks	Daily	Daily	Daily	Daily Ex. Sunday	Daily	Dista St. C	STATIONS	Telegraph	Dieta Willn		Daily	Daily Ex.Sunday	Daily	Daily	Daily
75	Yard	1626	L 7.00Am	L 10.05Pm	L 10.40Am	L 8.50Am	L12.15Am		ST. CLOUD	DХ	5 6.3 8	BCDNK RWXYZ	▲ 5.50Am	A 1.55Pm	A 2.10Pm	a 6.30pm	427 A 7.00Am
			7 .05	A 10.07Pm	A 10.42 AM]	A12.17Am	0.70			55.68	IJPX	L 5.47Am	1.53	L 2.07Pm	L 6.27Pm	6.56
		4	7.10			f 8.56		2.72	WAITE PARK		53.66			f 1.47			6.51
I-10	52	82	7.35			a 9.11		10.32	4.80		46.06	DP		s 1.33	••••••		6.35
I-15	110	28	7. 50 ⁻			s 9.20			COLD SPRING	· ·	41.26	DP	· · · · · · · · · · · · · · · · · · ·	s 1.24	•••••		6.25
I-20	49	35	8.00			s 9.30		19.61	RICHMOND	RI	36.77	DP		s 1.15			6.15
I-26		85	8.15			s 9.42		25.82	6.21 ROSCOE 5.42	XN	30.56	DP		a 1.03	••••••		6.04
I-81	51	86	8.40	·		s 9.53		31.24	PAYNESVILLE	SY	25.14	DPW		s1 2.53			5.53
								32.00	M. ST. P. & S. S. M RY. CROSSING	ļ	24.3 8	1					
1-87		84	8.55	.	 	f10.05		36. 6 9	4.69 HAWICK	ļ	19.69	P		f12.42			5.42
I-48	50	88	9.10			s10.17		43.31	, NEW LONDON	ND	13.07	DP		s12.31			5.29
1-48	50	29	9.20			s10.25		47.62		CR	8.76	DP		s12.23			5.20
<u></u>			A - 9.45Am		<u></u>	A 10.40Am		56.38	WILLMAR JCT		<u></u>	XPJ		L 12.05Pm		<u></u>	L 5.00Am
			2.45 20.51	.02 21.00	.02 21.00	1.50 80.75	.02 21.00		.Time Over Subdivision Average Speed Per Hour				.03 14.00	1.50 30.75	.03 14.00	.03 14.00	2.00 28.19

Westward trains are superior to eastward trains of the same class, except Nos. 8, 12, 30 and 32 are superior to Nos. 7, 11, 29 and 31 between Rice Jct. and St. Cloud.

		ar acity	SECOND	CLASS	FIRST	CLASS	g .	Time Table No. 58	Calls	ă		FIRST	CLASS	SECOND	CLAS
n 0.00	<u>.</u>	ļ ,		419		51	nce from usr	Effective August 11, 1946	raph C	noe fro	SIGNS	52		420	
Station	Sidings	Other Tracks		Daily		Daily	Distance i Willmar	STATIONS	Telegraph	Distance from Ihlen		Daily		Daily	
-102				L 2.00Pm		L 1.30Am		WILLMAR	WD	112.29	RDNWB CKX	A 12.10Am		A 2.55Am	
RA	INS	BET	WEEN SI	OUX CI	TY LIN	E JUNCT	ION	AND WILLMAR WILL BE GO	VER	NED E	Y SEC	OND SU	BDIVISI	ON SCHI	EDULI
				L 2.05Pm	,	L 1.35Am	0.41	SIOUX CITY LINE JCT		111.88	XPJ	A 12.05Am		A 2.47Am	
64	55	12		2.20		f 1.45	5.9 8	5.57 PRIAM		106.31	P	f11.55		2.35	•••••
70	5 0	82		2.30		s 1.57	12.00	RAYMOND	RA	100.29	DP	s11.48		2.23	
						490	19.09	7.09 M. W. RY. CROSSING		93.20	I				
77	50	82		2.42		s2.13	19.56	CLARĂ CITY	CA	92.73	DP	s11.35		2.13	
88	61	38		2.51		s 2.26	25.49	5.93 MAYNARD	му	86.80	DP	sl1.20		1.58	
87		15		2.57		1 2.32	29.22	3.73 ASBURY		83.07	P	f11.13		1.50	•••••
							33.20	C. M. ST. P. & P. RY. CROSSING		79.09	I	111.13		1.50	
92	49	80		3.05		s 2.47	34.60	1.40 GRANITE FALLS	GX	77.69	DNP	sl 1.05		1.40	
97	49	11		3.17		£ 2.57	89.86	5,26 LORNE		72.43	P	f10.52		1.30	
								4.05							
					••••••		43.91	M, & ST. L. RY. CROSSING		69.19	I				•••••
102	.58 .50	85 47		3.25	••••	s 3.08	44.22	HANLEY FALLS	HY	68.07	DP	s10.45		1.20	• • • • • • •
116	100	85		3.35 3.47		s 3.23	50.40 57.71	COTTONWOOD	С	61.89	DP	s10.32		1.10	• • • • • • • • • • • • • • • • • • • •
121	104	117		3.47 3.57		s 3.38 s 3.46	63.07	5.36 MARSHALL	GV MD	54.58 49.22	WDN WDN	s10.20		12.59	• • • • • • • • • • • • • • • • • • • •
141	104	-117		3.51		s 3.40	03.07		MD	49.22	CXP	s10.10		12.50	
•••••							63.22	C. & N. W. RY. CROSSING		49.07					
128	51	82		4.15		s 4.18	69.77	LYND	YD	42.52	DP	s 9.50		12.30	
184	80	3 8		4.30		s 4.30	76.02	RUSSELL7.87	RS	36.27	DP ·	s 9.38		12.20	•••••
-142		3 8		4.45		s 4.44	83.89	FLORENCE	F	28.40	DP	s 9.25		12.07Am	
147	50	56		4.55		s 4.57	88.90	RUTHTON	RV	23.39	DWP	s 9.13		11.58	
155		87		5.10		s 5.14	96.73	7.83 HOLLAND 8.50	HD	15 .56	DP	s 8.59		11.42	
•••••	•••••						105.23	C. R. I. & P. RY. CROSSING		7.06	•••••				••••••
•••••	•••••						105.25	.C. ST. P. M. & O. RY. CROSSING		7.04			· · · · · · · · · · · · · · · · · · ·		• • • • • • • • • • • • • • • • • • • •
					•••••		105.31	C. M. ST. P. & P. RY. CROSSING .		6.98					• • • • • • •
-164	80	65		5.25		s 5.47	105.54	PIPESTONE	NE	6.75	DNP	s 8.45		11.25	
170	Yard	332		A 5.35Pm		A 6.00Am	112.29	6.75 IHLEN	HN		RDNW CKXBP	L 8.30Pm		L 11.05Pm	
				3.30 31.44		4.25 25.33		Time Over Subdivision Average Speed Per Hour				3.35 31.22		3.42 30.23	

SEVENTH SUBDIVISION

EASTWARD

8 WESTWARD

w	EST	`WA	RD				E	IGHTH SUBDIVISIO	N				EA	STWAI	RD 9
nbers	Capa		SECOND CLASS	FII	RST CLA	ss	· E	Time Table No. 58	Calls		FII	RST CLA	ss	SECOND CLASS	
Station Numbers	888	ks	419		C. B.&Q. 16	51	Distance from Iblen	Effective August 11, 1946	Telegraph (Distance from Sioux City	C.B.&Q. 17 172	52		420	SIGNS
Stati	Sidings	Other Tracks	Daily		Daily	Daily	Dista Iblen	STATIONS	Tele	Dista	Daily	Daily		Daily	
I-170	Yard	332	L 6.20Pm			L 6.15Am		tHLEN	HN	112.88		A 8.30Pm		A 10.15Pm	RDNK XWCBP
I-175	50	108	6.30			s 6.25	4.60	4.60 JASPER	JA	108.28		s 8.20		10.05	DP
I-183	50	35	6.42			s 6.37	12.29	SHERMAN	FS	100.59		s 8.07		9.50	DP DNWP
I-186	82	223	7.11			в 7.15	15.62	GARRETSON	JC	97.26		s 8.00		9.40	KX
IA-7	49	80	7.20			f 7.26	21.83	6.21 BOOGE		91.05		f 7.20		9.10	P
							26,27	.C. ST. P. M. & O. RY. CROS'G.		86.61					I
IA-17	100	31	7.50			s 7.43	32.95	HILLS	HS	79.93		s 7.04		8.45	DP
							33.33	6.04		79.55					I
IA-23	100	37	8.01			s 7.55	39.37	LESTER	R	73.51		s 6.53		8.32	DP
							39.58	.C. R. I. & P. RY. CROSSING.		78.30				419	I
IA-30	108	34	8.20			s 8.08	46.27	ALVORD	AD	66.61		s 6.41		8.20	ĎР
IA-86	50	57	8.30			s 8.17	51. 9 6	DÖÖN 8:97	DO	60.92		s 6.31		8.05	DWCP
IA-45		19	8.45			s 8.31	60.93	7.55		51.95		s 6.16		7.52	P
IA-52	100	46	8.59			s 8.45	68.4 8	SIOUX CENTER	UX	44.40		s 6.04		7.40	DNP
IA-61		17	9.12			s 8.57	76.56	8.08 MAURICE		36.32		s 5.49		7.20	P
IA-66	49	29	9.20			s 9.07	81.6 8	STRUBLE	SB	31.20		s 5.40		7.10	DP
IA-73		15	9.31			f 9.18	89.07	WEST LeMARS		23.81		f 5.28		6.55	P
IA-78	46	40	9.39			s 9.27	94.22	MERRILL	M	18.66		s 5.20		6.45	DP
							99.69	WREN TOWER	GS	13.19					DNIP
IA-85	51	28	9.50	:		в 9.38	101.04	1.35 HINTON 6.56	н	11.84		s 5.10		6.30	DP
							107.60	\dots I. C. RY. CROSSING. \dots 2.42		5.2 8			•••••		M RXNB
	Yard	833	A 10.15Pm			9.50	110.02	26th STREET YARD	X	2.86		4.57		L 6.10Pm	WCKP
	Yard	934			L 12.45Pm A 12.50Pm	9.54 A 10.00Am	112.21	WALL STREET		0.67	A 1.18Pm L 1.15Pm	4.53 L 4.50Pm	•••••		YX
IA-97	===						112.88	Time Over Subdivision	sx					4.05	RDNKXBP
			3.55 28.71		.05 8.05	3.45 30.10		Average Speed Per Hour			.03 13.40	3.40 30.78		4.05 27.64	

10	W]	EST	WARD				ľ	NINTH SUBDIVISION	N				I	EASTW	ARD
	Свра	ar acity	SECONE	CLASS	FIRST	CLASS	a	Time Table No. 58	Calle	from	FIRST	CLASS		CLASS	
Station Numbers	821	F 2	No. 37.) 293	579	53	161	Distance fron Garretson	Effective August 11, 1946	Telegraph C	Distance fro Yankton	54	162	(C. & N.W. No. 38) 294	580	SIGNS
Stati	Sidings	Other Tracke	Daily Ex. Sun.	Daily	Daily Ex. Sun.	Daily	Dist	STATIONS	Tele	Dista Yanl	Daily Ex. Sun	Daily	Daily Ex. Sun.	Daily	
I-186	32	223		L OlPm		L 7.15Am		GARRETSON	JС	81.25		A 7.42Pm		A 7.50Pm	KDNW RXP
I-194	 	37		s11.20		s 7.32	8.25			73.00		s 7.25		s 7.25	P
 							14.45	C. ST. P. M. & O. RY. CROS'G.		66.80					1
	ļ						17,96	I. C. RY. CROSSING		63.29					
				11.45	L 6.44Pm	7.52	18.14	SIOUX FALLS JCT		63.11	A 9.32Am	7.06		7.01	J
I-205	89	186		A 11.50Pm	A 6.46Pm	s 8.40	18.40	SIOUX FALLS	SU	62.85	L 9.30Am	5 7 .05		Ĺ 7.00Pm	RDNXW KBP
							18.58	C. M. ST. P. & P. RY. CROS'G.		62.67					
							18.79	C. R. I. & P. RY. CROSSING.		62.46				• • • • • • • • • • • • • • • • • • • •	
						8.46	19.12	14th STREET YARD		62.13		6.38			X
I-215	<u> </u>	85				s 9.07	29.43	TEĀ	<u> </u>	51.82		■ 6.22			
1-222		49				s 9.21	36.00	6.57 LENNOX	ox	45.25		s 6.10			D
					• • • • • • • • • • • • • • • • • • •		36.21	C. M. ST. P. & P. RY. CROS'G.		45.04					I
I-231		36				s 9.35	44.61	3.54 C. & N. W. RY. CROSSING	D	36.64		s 5.52		•••••	DW
							48.15	3.86		33.10					1
I-238		35				s 9.51	52.01	VIBORG	VB	29.24		s 5.33			D
I-245		43	,			s10.09	59.40	7.39 	RN	21.85		s 5.22			D ,
I-249		7				#10.18	63.51	TALMO		17.74		£ 5.13			
I-255		42				s10.29	68.58	volin	vo	12.67		s 5.02			D
			L 7.02Am			s10.31	6 8.91	G. N. JCT	l	12.34		s 4.59	A 9.28Am		RJ
I-260		18	s 7.20			s10.41	74.41	MISSION HILL	<u></u>	6.84		s 4.48	s 9.15		
			A 7.35Am			s10.52	79.80	5.39 C. & N. W. JCT	 	1.45		s 4.35	L 9.03Am		R J
							79.84	C. M. ST. P. & P. RY. CROS'G.	[·····	1.41					М
							80. 3 6	C. M. ST. P. & P. RY. CROS'G.		.89					M
	ļ			 			80. 66	C. & N. W. RY. CROSSING		.59					RDWCX
I-267	Yard	172	·····	<u></u>		A 11.00Am	81.25	YANKTON	YK			L 4.30Pm		*******	КВ
			.33 19.80	.49 22.53	.02 7.80	3.45 21.66		Time Over Subdivision . Average Speed Per Hour			.02 7.80	3.12 25.39	.25 26.13	.50 22 .08	

Westward trains are superior to eastward trains of the same class, except No. 580 is superior to No. 579 Sioux Falls to Garretson.

W	WESTWARD TENTH SUBDIVISION EASTWARD 11															
		Car acity	SEC	OND CL	ASS	FIRST	CLASS	from	Time Table No. 58	Calle	g .		FIRST	CLASS	SECOND	CLASS
Station Numbers	. 59	r ke			265		53	Distance fro Watertown	Effective August 11, 1946	Telegraph C	Distance from Sioux Falls	SIGNS	54		266	
Stati	Siding	Other Tracks			Daily Ex.Monday		Daily Ex. Sunday	Dist Wat	STATIONS	Tele	Dist		Daily Ex. Sunday		Daily Ex. Sunday	
C-92	Yard				L 7.00Am		L 3.35Pm	-	WATERTOWN	wn	103.37	<u> </u>	А. 1.20Рп		A 1.00Pm	
	TR	AINS	BETWI	EEN W.	& S. F.	JCT. AN	D WATE	RTOV	VN WILL BE GOVERNE	DB	Y ELE	VENT	H SUBE	IVISION	SCHED	JLES.
					L 7.05Am		L 3.40Pm	1.27	W. & S. F. JCT		102.10	RJX	A 1.15Pm	<i>.</i>	A 12.55Pm	
W8-4		9			f 7.13		i 3.46	4.31	FOLEY 6 52		99.06		f 1.07		£12.45	
WS-11		29			s 7.30		s 3.56	10.83	THOMAS		92.54		s12.54		s12.25	
WS-18		29			s 7.50		s 4.07	18.09	HAYTI	H.	85.28	DW	s 2.41		#12.05Pm	
WS-23		27			■ 8.15		s 4.18	23.41	LAKE NORDEN	NR	79.96	D	s12.30		s11.45	
WS-30		29			s 8.35		s 4.30	30.03	6.62 BADGER 9.18	В	73.34	D	s 2.16Pm		s11.20	
								39.21	.C. & N. W. RY. CROSSING.		64 .16	M				
WS-39		28			■ 9.20		s 4.46	39.40	ARLINGTON	AR	63.97	D	si 1.56		₅ 10.45	
· · · · · · · · ·								40,37	.C. & N. W. RY. CROSSING.		63.00	I				
W8-45		12			f 935		f 4.56	45.05	4.68 AHNBERG		58.32	w	fl 1.44		f10.20	
WS-49		26			s I 0.00		s 5.05	49.23	6.02	SN	54.14	D	si 1.34		s I 0.00	
W8-55		48			s10.20		s 5.15	85.25	NUNDA 5.76	NU	48.12	D	si1.21		s 9.25	
WS-61		28		.:	∎10.35		s 5.26	61.01	RUTLAND, S. D 6.26	RU	42.36	D	s 11.09	·····	s 9.00	· · · · · · · · · · · · · · · · · · ·
<u> </u>								67.27	.C. M. ST. P. & P. RY. CROS.		36.10					
W8-67		26			s I 0.57		s 5.37	67.28	0.01 WENTWORTH 7.62	wн	36.09	D	10.57		s 8.35	
WS-75		37			11.25ء		s 5.52	74.90	CHESTER	СН	28.47	DW	s10.40		s 8.05	· · · · · · · · · · · · · · · · · · ·
WS-82		45			sl 1.55		s 6.04	82.51	COLTON 5.82	CO	20.86	D	si 0.24		s 7.30	•••••
WS-88		15			#12.15Pm		s 6.15	88.33	LYONS		15.04		s10.09		s 7.05	
W8-94		14			■12.35		s 6.25	93.92	5.59 CROOKS		9.45		s 9.55		• 6.40	
WS-98		8					f 6.32	97.71	QUINCY		5.66		f 9.46			
WS-102		39			s 1.10		f 6.40	101.75	LEVEL SIDING		1.62	xc	f 9.37		s 6.10	•••••
				· · · · · · · · · · · · · · · ·				101.87	C. M. ST. P. & P. RY. CROS.		1.50					
		INC	DETWE	N SIGU	A 1.15Pm		A 6.44Pm		SIOUX FALLS JCT	JED.	.26	J	L 9.32Am	USION S	L 6.05Am	F.C.
	KA	INS	BEIWEE	.N 2100	A FALLS	JUI. A	MD 2100	UX FA	LLS WILL BE GOVERN	IED	BY N	DNRB	PORDIA	ISIUNS	CHEDUL	E5.
I-205	39	186			A 1.20Рт		A 6.46Pm	103.37	SIOUX FALLS	su			L 9.30Am		L 6.00Am	
					6.10 16.51		3.04 33.62		Time Over Subdivision Average Speed Per Hour				3.43 27.40		6.50 15.08	


12	W	ES7	TWARI				1	ELEVENTH SUBDIV		EASTWARD				ED		
		ar acity	THIRD	CLASS	FIRST	CLASS	g	Time Table No. 58	Calls	g ·		FIRST	CLASS	ТН	IRD CLA	ss
0.00 0.00			529	531	53	185	noe from n	Effective August 11, 1946			SIGNS	186	54	530	532	
Station Numbers	Sidings	Other Traoks	Daily Ex. Sunday	Daily Ex. Sunday	Daily Ex. Sunday	Daily Ex. Sunday	Distance Benson	STATIONS	Telegraph	Distan Huron		Daily Ex. Sunday	Daily Ex. Sunday	Daily Ex. Sunday	Daily Ex. Sun.	
A133						L 12.20Pm		BENSON	BN	161.83	RDNW BXKI					
T	RAI	NS E	BETWEE	N WATE			CT. A	ND BENSON WILL BE (OVI	ERNE	D BY			VISION S	CHEDU	LES.
			L 8.00Am			L 12.24Pm	0.78	WATERTOWN LINE JCT	ļ	161.05	JXPY	A 5.24Pm		A 4.00Pm		
C 9		84	s 8.30			s12.38	7.88	7.10 DANVERS	DR	153.95	D	s 5.11		s 3.35		
C 16		33	s 9.00			s12.52	15.83		ow	146.00	D	s 4.56		a 3.10		
C 22	45	146	s11.20			■ 1.04	21.96	APPLETON	AU	139.87	DNWX	s 4.44		s 2.45		•••••
					·····		22.73	C.M.ST.P.&P.RY.CROSSING	<u></u>	139.10	I					
C 30		34	s11.50			s 1.20	30.65	LOUISBURG	BG	131.18	D	s 4.27		s 2.00		
C 37	44	26	s12.20Pm			\$1.33	87.14	BELLINGHAM	BA	124.69	D	s 4.14		\$1.33 529		
C 46		35	\$12.50			s 1.49	46.34	9.20 NASSAU 5.49	NA	115.49	D	s 3.59		12ٌ.50		
C 52	45	26	s 1.30			s 2.00	51.8 3	6.15	BE	110.00	D	s 3.49		s12.35		
C 58	<u></u>	86	s 2.00			s 2.14	57.98	LA BÖLT	ВО	103.85	D	s 3.40		#12.15Pm		
C 66		15	185-186 s3.25			s2.3 I	65,56	7.58 STOCKHOLM	sk	96.27	D	s3.25		s11.45		
C 73	48	81	s. 4.09			s 2.47	72.82	SOUTH SHORE	VR	89.01	DW	s 3.10		s11.20		
C 79		10	f 4.40			f2.58	78.77	7.32	ļ	83.06		f2.58		fi1.00		• • • • • • • • • • • • • • • • • • • •
C 86		35	£ 5.00			£ 3.12	86.09	RAUVILLE	ļ	75.74		f 2.42		£10.35		
							91.49			70.34						
					105	_53	91.80	.c. & N. W. RY. CROSSING		70.03	RDNX					
C 92	Yard	261	A 5.30Pm	L 1.30Am	L 3.35 _{Pm}	3.25 •3.40	9 1.99	WATERTOWN	wn	69.84	BWCK	s 2.30	A 1.20Pm	L 10.15Am	A 10.30 AM	
				1.35	A 3.40Pm	3.45	93.26	W. & S. F. JCT 8.63		6 8.57	RJX	2.13	L 1.15Pm		10.25	
C102		34		s 1.55		s 4.01	101.89	6.35	GR	59.94	D	s 1.56			■10.00	
C109	<u></u>	37		s 2.15		s 4.13	108.24	HAZEL	z	53.59	D	в 1.44			s 9.40	
							115.16	C.M.ST.P.&P.RY.CROSSING		46.67						
C116		41		s 2.40		s 4.26	115.49	0.01 VIENNA	VA	46.34	D	s 1.30			s 9.15	
C124		35		s 3.05		s 4.44	124.05	WILLOW LAKE 6.37	wĸ	37.78	D	s 1.14		[s 8.50	
C130		15		f 3.20		f 4.58	130.42	MELHAM	ļ.,	81.41		f12.59			f 8.35	
C136		- 85		s 3.35		s 5.11	136.19	BANCROFT	BF	25.64	D	sl 2.48			8.20	
C141		3 5		a 3.50		s 5.21	140.64	OSCEOLA	sc	21.19	DW	s12.38			s 8.05	
C149		85		s 4.10	ļ	s 5.37	148.36	7.72 YALE4.39	YA	13.47	D	s! 2.22		ļ	s 7.45	
C153		13		1 4.25		£ 5.46	152.75	SHEFFIELD		9.08	ļ	#12.13Pm			f 7.30	
				ļ			161.20	.C. & N. W. RY. CROSSING.		0.63	RDN				- 700	
C162	Yard	166		A 5.00Am		A 6.10Pm	161.83	HURON	HU	<u> </u>	CXWB	<u>ъ 11.55Аm</u>			L 7.00Am	
			9.30 9.43	3.30 19.95	.05 15.24	5.46 27.92		Time Over Subdivision Average Speed Per Hour				5.29 29.37	.05 15.24	5.45 15.86	3.30 19.95	

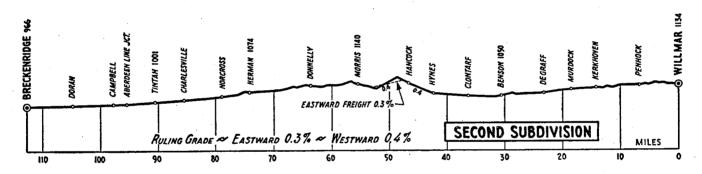
WE	WESTWARD TWELFTH SUBDIVISION EASTWARD 13														
	Cap	ar acity	THIRD	CLASS	FIRST	CLASS	ine	Time Table No. 58	Calls	Ħ		FIRST	CLASS	THIRD	CLASS
n Jers		g		595		191	Distance from Aberdeen Line Jet.	Effective August 11, 1946	raph C	Distance from Aberdeen.	SIGNS	192		596	
Station Numbers	Sicings	Other Tracks		Daily Ex. Sun.		Daily Ex. Sun.	Dista Abero Jot.	STATIONS	Telegraph	Dista Aber		Daily Ex. Sun.		Daily Ex. Sun.	
	ļ	ļ		L 6.00Am		L 5.15Am		ABERDEEN LINE JCT		119.23	JRPXY	A 11.55βπ		A 12.01Pm	
E45		36		f 6.20		f 5.30	7.84	7.84 KUTZER3.45		111.39		#11.40		111.40	
							11.29	C. M. ST. P. & P. RY. CROSSING		107.94 107.87	D			s11.30	• • • • • • • • • • • • • • • • • • • •
E48 E50		15 22		s 6.30 f 6.35		s 5.39 f 5.43	11.36 13.02	FAIRMOUNT	FA	107.87	ע	s11.32		#11.25	• • • • • • • • • • • • • • • • • • • •
	 	 						4.91							
E55		10		f 6.50 s 7.10		1 5.52	17.93 25.47	7.54 HANKINSON	BI	101.30 93.76	DW	#11.16 #11.02		f 1. 5 s 0.55	
E62	50	53		8 7.10		s 6.07	25.47	0.36 M. ST. P. & S. S. M. RY. CROSSING		93.40	Bw	\$11.02		810,0	
							27.99	M. ST. P. & S. S. M. RY. CROSSING		91.24					
E70	 	23	,	1 7.25		f 6.20	32.67	4.68 STILES		86,56		f10.45		110.30	
E74		54		s 7.45		s 6.32	37.46	4.79 LIDGERWOOD	DK	81.77	D	s10.35		s10.15	
E80		82		s 8.00		s 6.45	43.60	6.14 GENESEO	GO	75.63	D	s10.21		s 9.50	
E86		84		s 8,20 596 s 9 ,15		s 6.55	48.76	5.16 CAYUGA 6.13	CU	70.47	D RDW	s10.10		s 9.35 595 s 9.15	
E92	50	85		₅9.̈́lั5	.	5 7.10	54.89		RJ	64.34	CXKB	s 9.58		±9.15	
<u> </u>	<u> </u>						55.16	FORBES LINE JCT		64.07	YJX				
F9	ļ	. 36		s 9.45		s 7.30	64.24	9.08 HAVANA	wB	54.99	D	s 9.40		s 8.20 191 s 7.40	
F16	ļ	. 85		s10.10		s 7.40	70.82	KIDDÉR	KS	48.41	D	• 9.29		s7.40	
	· ·····	·····	•••••			7.50	74.35	5.09		44.88 39.79		s 9.15		s 7.2 0	
F24 F30		. 9		s10.30		s 7.53	77.44 85.08	WEST BRITTON	MN	34.15	D	s 9.15		s 7.05	
	╫			·				6.36						·	
F36 F42	ļ	. 34		#11.20 #11.35		s 8.15	91.44 96.87	CLAREMONT	QC	27.79	D	s 8.53		s 6.45	
F47		. 33		s11.55		s 8.33	102,28	5.41 PUTNEY	NY	16.95	D	s 8.33		6.10	
F51		. 7		#12.10Pm	1	1 8.39	106.18	3.90 TACOMA PARK		13.05		s 8.25		1 5.55	
F55		. 23	<u>]</u>	112.25	<u></u>	1 8.45	109.93	3.75 PLANA		9.30		1 8.18	<u> </u>	1 5.40	
							118.59	C. M. ST. P. & P. RY. CROSSING		0.64	1				
 							118.61	C. & N. W. RY. CROSSING		0.62	IRDNW		.	ļ	
F64	Yard	231		A 1.00Pm		A 9.05An	119.23	ABERDEEN	FN		CXYK	L 8.00P	n	<u>ь 5.00</u> Ап	<u> </u>
				7.00 17.03		3:50 31.10		Time Over Subdivision Average Speed Per Hour				3.55 30.44		7.01 16.99	


14	W.	EST	WARD				TH	IRTEENTH SUBDIVISION	N					EASTV	VARD
Numbers	Caps	ar acity		SECOND	CLASS		ä	Time Table No. 58	Calls	B			SECOND	CLASS	
n Nur						337	nce from nd	Effective August 11, 1946		Distance from Forbes	SIGNS	338			
Station	Sidings	Other Tracks			·	Daily Ex. Sunday	Distance Rutland	STATIONS	Telegraph	Dista Forbe		Daily Ex. Sunday			
E92	50	35				ъ 7.40 _{Ат}		RUTLAND, N. D	RJ	63.02	RDW CXKB	A 2.20Pm			
							0.27	FORBES LINE JCT		62.75	XYJ				
E98		. 9				s 8.00	6.87	BELLE PLAINE		56.15		s 2.03			
E103	ļ	i	1	1			11.85	BROOKLAND	1		- 	s 1.50			
E110		34				s 8.35	18.91	STRAUBVILLE		44.11		s 1.30			
E116		33				s 8.50	25.03	CRESCENT HILL		37.99		s 1.10			
E121		35				s 9.01	29.38	NEWTON		33.64		s12.57			
			l .				29.77	C. & N. W. RY. CROSSING		33.25					
E123		8	1	!			31.34	PORT EMMA		31.68		s 12.50			
E126		34				s 9.15	3 5.01	GUELPH	GÜ	28.01	D	s12.40			
E134	ļ. .	35	1			s 9. 3 5	42.1 0	7.09 SILVER LEAF		20.92		s12.15Pm			
		1	1				49.43	C. M. ST. P. & P. RY. CROSSING		13.59			1		
E141	1	1			l	s10.05	49.65	ELLENDALE	N	13.37	D	s11.55			
E155	Yard	103				A 10.45Am	63.02	FORBES	FO		RDXY	L 11.00Am			
						3.05 20.43		Time Over Subdivision Average Speed Per Hour				3.20 18.90			

BUSINESS TRACKS

NAME	LOCATION	Capac- ity Cars	Switch Opening
Third Subdivision Tileston Mill Spur	3.57 miles east of St. Cloud	288	East
North Star Granite Corp. Spur Cold Spring Granite Spur	2.47 miles west of Rice Jct 4.23 miles west of Rice Jct 5.01 miles west of Rice Jct 1.75 miles west of Hawick 3.02 miles west of Hawick 1.65 miles east of New London .67 mile east of Spicer	41 7 7 84 151	East West East E & W E & W E & W
Eighth Subdivision Transfer Track with C. St. P. M. & O. Ry	4.44 miles west of Booge	14	East
Ninth Subdivision Naomi Spur	2.50 miles west of Lennox	7	East
Thirteenth Subdivision Pehl Spur	8.91 miles east of Forbes	9	East







Elevation___ 175

Page 16 (outside rear cover) is blank.